

# Journal of Advanced Zoology

ISSN: 0253-7214 Volume 45 Issue 3 Year 2024 Page 925-932

# Applications Of Artificial Intelligence (AI) For Detection & Controlling Environmental Pollution : A Short Review

Madhumita Mondal<sup>1</sup>, Rita Mondal<sup>2</sup>, Moumita Das<sup>3</sup>, Bilash Samanta<sup>4</sup>, Ranajit Kumar Khalua<sup>5</sup>

<sup>1</sup>Assistant Professor, Department of Zoology, Ghatal Rabindra Satabarsiki Mahavidyalaya, Paschim, Medinipur, W.B., India.

<sup>2,3</sup>SACT- Dept of Nutrition, Mahishadal Raj College & PhD Scholar, Dept. of Home Science, CMJ University, Meghalaya, India.

<sup>4</sup>SACT- Dept of History, Narajole Raj College, W.B., India. <sup>\*5</sup>Vice Principal & Associate Professor, Narajole Raj College, W.B., India.

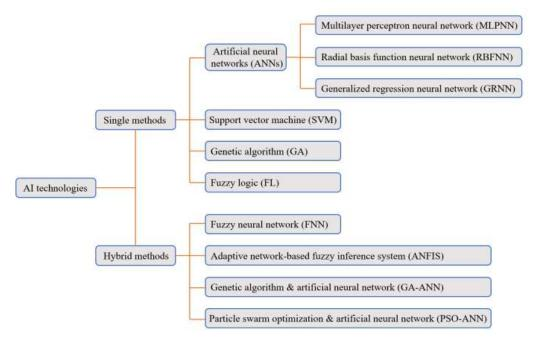
\*Corresponding Author: Ranajit Kumar Khalua

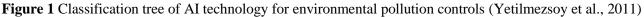
\*Vice Principal & Associate Professor, Narajole Raj College, W.B., India. Email: rknrc69@gmail.com

Environmental pollution has emerged as a pressing global issue with<br/>far-reaching consequences for ecosystems, public health, and the<br/>planet's sustainability. As traditional methods struggle to keep pace<br/>with the scale and complexity of pollution, innovative technologies<br/>such as Artificial Intelligence (AI) have emerged as powerful tools<br/>for detecting and controlling environmental pollution. This article<br/>explores the role of AI in addressing environmental pollution and its<br/>potential to revolutionize environmental management practices. AI<br/>enables us to detect pollution, assess environmental risks, and<br/>implement targeted interventions to mitigate pollution levels<br/>effectively by leveraging advanced technologies, data analytics, and<br/>predictive modelling.CC License<br/>CC-BY-NC-SA 4.0Keywords: pollution, AI, water pollution, data fusion, soil, sensor.

#### Introduction

In recent years, environmental pollution has emerged as a pressing global issue with far-reaching consequences for ecosystems, public health, and the planet's sustainability (Tong and Soskolne, 2007). As traditional methods struggle to keep pace with the scale and complexity of pollution, innovative technologies such as Artificial Intelligence (AI) have emerged as powerful tools for detecting and controlling environmental pollution (Nishant et al., 2020). This article explores the role of AI in addressing environmental pollution and its potential to revolutionize environmental management practices.





## **1. DETECTING POLLUTION WITH AI**

Detecting pollution using artificial intelligence (AI) involves leveraging various technologies and methodologies to analyze environmental data and identify patterns indicative of pollution levels (Liang et al., 2023). One of the key strengths of AI lies in its ability to analyze vast amounts of data quickly and accurately (Chen and Zhang, 2014). In the context of environmental pollution, AI-powered sensors and monitoring systems play a crucial role in detecting pollutants in air, water, and soil.

#### **1.1. Air Pollution Monitoring:**

AI-based air quality monitoring systems utilize sensor networks, satellite data, and machine learning algorithms to detect pollutants such as particulate matter (PM2.5 and PM10), nitrogen dioxide (NO2), sulfur dioxide (SO2), and ozone (O3). These systems can provide real-time air quality data, identify pollution hotspots, and predict air quality trends, enabling authorities to take timely action to mitigate pollution levels and protect public health (Patel, 2024).



Figure: 2 AI for clean Air (Masood and Ahmad, 2021).

Air pollution monitoring with AI involves the use of artificial intelligence (AI) techniques to gather, analyze, and interpret data related to air quality. This can include monitoring various pollutants such as particulate matter (PM), nitrogen dioxide (NO2), sulfur dioxide (SO2), carbon monoxide (CO), ozone (O3), and volatile organic compounds (VOCs). AI can play a crucial role in improving the accuracy, efficiency, and scalability of air quality monitoring systems (Masood and Ahmad, 2021). Here is some ways AI can be applied in this context:

*Data Collection and Analysis:* AI algorithms can process data from various sources, including ground-based monitoring stations, satellite imagery, weather forecasts, and crowd-sourced data from IoT devices and smartphones. Machine learning techniques can help in analyzing this data to identify patterns, trends, and correlations related to air pollution (Yang et al., 2022).

*Predictive Modelling*: AI models can forecast air pollution levels based on historical data, meteorological conditions, and other relevant factors. These models can help authorities and individuals anticipate high pollution events, enabling them to take preventive measures such as implementing traffic restrictions or issuing health advisories (Masood and Ahmad, 2021).

*Sensor Networks:* AI can optimize the deployment and management of air quality sensors in urban areas. Machine learning algorithms can determine the most effective locations for sensors, dynamically adjust sampling frequencies based on real-time data, and identify sensor malfunctions or anomalies (Arroyo et al., 2019).

**Pollution Source Identification**: AI techniques such as neural networks and convolutional neural networks (CNNs) can analyze spatial and temporal data to identify sources of pollution. This information can assist policymakers in developing targeted strategies to mitigate pollution from specific industrial facilities, transportation routes, or other sources (Sun et al., 2019).

*Air Quality Index (AQI) Prediction:* AI models can predict the AQI for specific locations based on input variables such as pollutant concentrations, meteorological data, and geographical features. These predictions can help individuals make informed decisions about outdoor activities and protect vulnerable populations such as children and the elderly (Hardini et al., 2023).

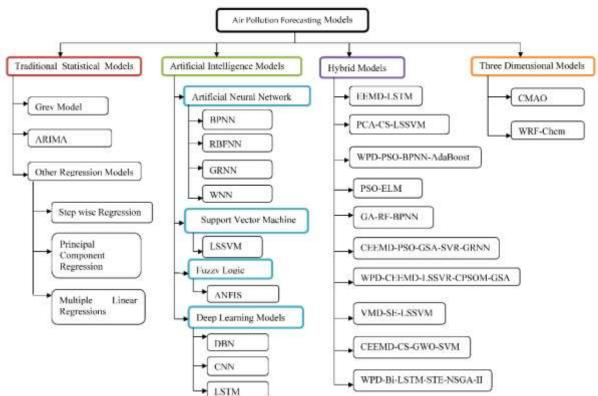
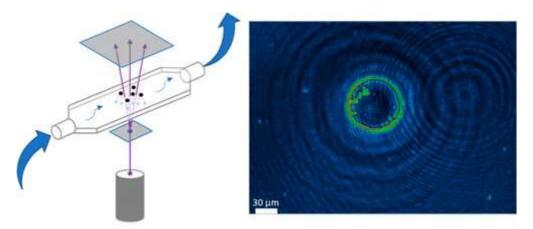


Figure: 3 Different Methods of Air Pollution Forecasting (Gu et al., 2022).

#### **1.2. Water Pollution Detection:**

AI algorithms can analyze satellite imagery and sensor data to detect changes in water quality parameters such as turbidity, temperature, pH, and levels of pollutants like heavy metals, pesticides, and industrial effluents. By monitoring water bodies such as rivers, lakes, and oceans, AI-powered systems can identify sources of pollution, track pollutant dispersal patterns, and assess the impact on aquatic ecosystems.



Dynamic DIHM Automated Identification Figure: 4 Water Pollution Detection with AI (Detecting water pollutants using AI by McGill University)

Water pollution detection through AI involves using artificial intelligence techniques to monitor, analyze, and identify contaminants in water bodies (Shafi et al., 2018). Here's how AI can be applied specifically to detect water pollution:

*Sensor Networks:* Deploying networks of water quality sensors equipped with AI algorithms can continuously monitor various parameters such as pH, dissolved oxygen, turbidity, temperature, and the presence of specific pollutants like heavy metals or organic compounds. AI can analyze the sensor data in real-time to detect anomalies and identify potential pollution sources (Manjakkal et al., 2021).

*Machine Learning Models*: By training machine learning models on historical water quality data, AI can learn to recognize patterns indicative of pollution events. These models can detect abnormal changes in water quality parameters and alert authorities to potential pollution incidents. Supervised learning algorithms can be used to classify water samples as polluted or clean based on their characteristics (Liu et al., 2022).

*Remote Sensing:* Satellite imagery and remote sensing data can be used to monitor large water bodies such as rivers, lakes, and coastal areas. AI algorithms can analyze these images to detect changes in water color, algae blooms, sedimentation, or the presence of pollutants. This information can help identify pollution sources and assess the extent of environmental damage.

*Acoustic Sensors:* AI-powered acoustic sensors can detect sounds generated by underwater activities such as industrial discharges, ship traffic, or illegal dumping. By analyzing the acoustic signatures, AI algorithms can identify abnormal sounds associated with pollution events, allowing for timely intervention.

*Bioinformatics:* AI techniques can analyze biological data such as DNA sequences, microbial communities, or aquatic organism behavior to assess water quality and detect pollution. Changes in the composition and diversity of aquatic organisms can indicate environmental stressors, contamination, or ecological imbalances.

**Data Fusion**: Integrating data from multiple sources, including water quality sensors, satellite imagery, weather data, and geographical information systems (GIS), can provide a holistic view of water pollution dynamics. AI algorithms can fuse these diverse datasets to identify pollution hotspots, track pollutant dispersion, and assess the impact on aquatic ecosystems.

*Crowdsourced Monitoring*: AI can facilitate crowdsourced water quality monitoring initiatives by analyzing data collected by citizen scientists using smartphone apps or portable testing kits. By aggregating and analyzing

this data, AI can identify trends, prioritize monitoring efforts, and raise awareness about water pollution issues in local communities (Shafi et al., 2018).

*Predictive Analytics:* AI-powered predictive models can forecast water quality trends and anticipate pollution events based on environmental factors, human activities, and historical data. These models can help authorities proactively implement pollution prevention measures and mitigate the impact of contamination on water resources.

#### **1.3. Soil Contamination Assessment:**

AI techniques such as remote sensing, geographic information systems (GIS), and predictive modeling are used to assess soil contamination levels and identify areas at risk of soil pollution. By analyzing soil composition, land use patterns, and historical pollution data, AI algorithms can help prioritize remediation efforts and minimize the spread of contaminants (van Straalen, 2002).

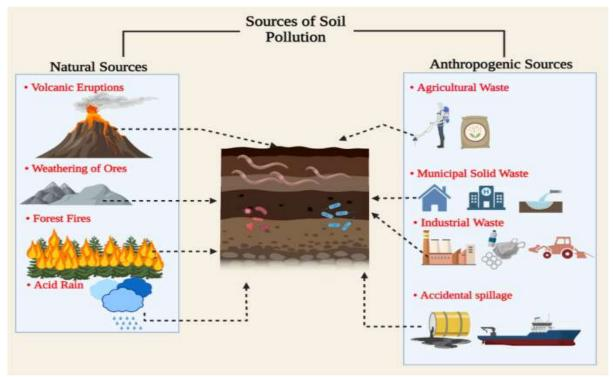


Figure: 5 Soil Pollution Detection with AI (Gautam et al., 2023)

Soil contamination assessment with AI involves leveraging artificial intelligence techniques to identify, characterize, and mitigate the presence of contaminants in soil. Here are several ways AI can be applied in this context:

*Remote Sensing and Imaging:* AI can analyze satellite imagery and remote sensing data to detect changes in soil properties and vegetation cover that may indicate contamination. Advanced image processing algorithms can identify spectral signatures associated with contaminated areas, facilitating large-scale assessment and monitoring efforts (Mulder et al., 2011).

*Machine Learning for Predictive Modeling*: Machine learning algorithms can be trained on historical soil quality data to develop predictive models for assessing contamination risks. These models can analyze various factors such as land use, geological characteristics, proximity to industrial sites, and historical pollution incidents to predict areas with a higher likelihood of soil contamination.

*Sensor Networks and IoT Devices*: Deploying sensor networks and IoT devices equipped with AI algorithms can provide real-time monitoring of soil quality parameters such as pH, moisture content, nutrient levels, and the presence of contaminants. AI-driven sensor data analysis can detect anomalies, identify pollution sources, and trigger timely remediation actions (Khalil et al., 2014).

*Geospatial Analysis and GIS Integration*: AI techniques can analyze geospatial data and integrate it with geographic information systems (GIS) to map and visualize soil contamination patterns. By combining soil sample data with environmental, demographic, and land use data, AI can identify vulnerable areas, prioritize sampling efforts, and inform land management decisions (Jiang and Yao, 2010).

*Bioinformatics and Soil Microbial Analysis*: AI algorithms can analyze DNA sequencing data and microbial community compositions in soil samples to assess contamination levels and identify pollutant-degrading microorganisms. By understanding the microbial ecology of contaminated soils, AI can facilitate bioremediation strategies for remediation and restoration purposes.

#### 2. CONTROLLING POLLUTION THROUGH AI SOLUTIONS

Beyond detection, AI offers innovative solutions for controlling environmental pollution and promoting sustainable practices.

#### 2.1. Smart Environmental Monitoring Systems:

AI-powered sensor networks and IoT devices can autonomously monitor pollution sources, adjust operations in real-time, and optimize resource utilization to minimize environmental impact. For example, smart grids can dynamically manage energy distribution to reduce carbon emissions, while intelligent waste management systems can optimize collection routes and recycling processes to minimize landfill waste (Shafi et al., 2018).

#### 2.2. Predictive Modeling and Risk Assessment:

AI-driven predictive models enable policymakers and environmental agencies to anticipate future pollution trends, identify potential environmental risks, and develop targeted interventions to prevent pollution incidents. By analyzing historical data and environmental parameters, AI algorithms can forecast the impact of climate change, urbanization, and industrial activities on pollution levels, allowing for proactive mitigation strategies (Ayturan et al., 2018).

#### 2.3. Environmental Remediation Technologies:

AI is revolutionizing environmental remediation efforts by accelerating the development of innovative cleanup technologies and techniques. From autonomous drones for aerial reforestation to AI-powered robots for contaminated soil remediation, these technologies offer efficient and cost-effective solutions for restoring ecosystems and mitigating pollution impacts (Tunesi et al., 2021).

Rank	Countries/regions	Count	Centrality
1	China	524	0.08
2	The United States	455	0.24
3	England	136	0.27
4	India	136	0.09
5	South Korea	109	0.04
6	Italy	89	0.14
7	Germany	78	0.05
8	China Taiwan	73	0.06
9	Spain	71	0.12
10	Australia	68	0.19

Table: 1 The top 10 countries publishing research on AI and air pollution (Guo et al., 2022)

Rank	Institutions	Count	Centrality
1	Chinese Academy of Sciences (China)	58	0.06
2	Tsinghua University (China)	33	0.12
3	Wuhan University (China)	31	0.01
4	Peking University (China)	29	0.04
5	Nanjing University of Information Science and Technology (China)	27	0.02
6	Zhejiang University (China)	27	0.04
7	Sun Yat Sen University (China)	25	0.04
8	Emory University (USA)	24	0.02
9	University of Chinese Academy of Sciences (China)	23	0.01
10	National Aeronautics and Space Administration (USA)	22	0.07

Table: 2 The top 10 institute publishing research on AI and air pollution (Guo et al., 2022)

## Conclusion

As the global community grapples with the challenges of environmental pollution, AI emerges as a powerful ally in the fight to protect our planet and safeguard future generations. By leveraging advanced technologies, data analytics, and predictive modelling, AI enables us to detect pollution, assess environmental risks, and implement targeted interventions to mitigate pollution levels effectively. As we embrace the potential of AI-driven solutions, we move closer to a sustainable future where environmental protection and technological innovation go hand in hand.

## **References:s**

- 1. Arroyo, P., Herrero, J. L., Suárez, J. I., & Lozano, J. (2019). Wireless sensor network combined with cloud computing for air quality monitoring. Sensors, 19(3), 691.
- 2. Ayturan, Y. A., Ayturan, Z. C., & Altun, H. O. (2018). Air pollution modelling with deep learning: a review. International Journal of Environmental Pollution and Environmental Modelling, 1(3), 58-62.
- 3. Chen, C. P., & Zhang, C. Y. (2014). Data-intensive applications, challenges, techniques and technologies: A survey on Big Data. Information sciences, 275, 314-347.
- 4. Gautam, K., Sharma, P., Dwivedi, S., Singh, A., Gaur, V. K., Varjani, S., ... & Ngo, H. H. (2023). A review on control and abatement of soil pollution by heavy metals: Emphasis on artificial intelligence in recovery of contaminated soil. Environmental research, 225, 115592.
- 5. Gu, Y., Li, B., & Meng, Q. (2022). Hybrid interpretable predictive machine learning model for air pollution prediction. Neurocomputing, 468, 123-136.
- 6. Guo, Q., Ren, M., Wu, S., Sun, Y., Wang, J., Wang, Q., ... & Chen, Y. (2022). Applications of artificial intelligence in the field of air pollution: A bibliometric analysis. Frontiers in Public Health, 10, 933665.
- 7. Hardini, M., Sunarjo, R. A., Asfi, M., Chakim, M. H. R., & Sanjaya, Y. P. A. (2023). Predicting air quality index using ensemble machine learning. ADI Journal on Recent Innovation, 5(1Sp), 78-86.
- 8. Jiang, B., & Yao, X. (2010). Geospatial analysis and modeling of urban structure and dynamics: An overview. Geospatial analysis and modelling of urban structure and dynamics, 3-11.
- 9. Khalil, N., Abid, M. R., Benhaddou, D., & Gerndt, M. (2014, April). Wireless sensors networks for Internet of Things. In 2014 IEEE ninth international conference on Intelligent sensors, sensor networks and information processing (ISSNIP) (pp. 1-6). IEEE.
- Liang, L., Daniels, J., Bailey, C., Hu, L., Phillips, R., & South, J. (2023). Integrating low-cost sensor monitoring, satellite mapping, and geospatial artificial intelligence for intra-urban air pollution predictions. Environmental Pollution, 331, 121832.
- 11. Liu, X., Lu, D., Zhang, A., Liu, Q., & Jiang, G. (2022). Data-driven machine learning in environmental pollution: gains and problems. Environmental science & technology, 56(4), 2124-2133.
- 12. Manjakkal, L., Mitra, S., Petillot, Y. R., Shutler, J., Scott, E. M., Willander, M., & Dahiya, R. (2021). Connected sensors, innovative sensor deployment, and intelligent data analysis for online water quality monitoring. IEEE Internet of Things Journal, 8(18), 13805-13824.

- 13. Masood, A., & Ahmad, K. (2021). A review on emerging artificial intelligence (AI) techniques for air pollution forecasting: Fundamentals, application and performance. Journal of Cleaner Production, 322, 129072.
- Masood, A., & Ahmad, K. (2021). A review on emerging artificial intelligence (AI) techniques for air pollution forecasting: Fundamentals, application and performance. Journal of Cleaner Production, 322, 129072.
- 15. McGill University (2022). Detecting water pollutants using AI.
- 16. Mulder, V. L., De Bruin, S., Schaepman, M. E., & Mayr, T. R. (2011). The use of remote sensing in soil and terrain mapping—A review. Geoderma, 162(1-2), 1-19.
- 17. Nishant, R., Kennedy, M., & Corbett, J. (2020). Artificial intelligence for sustainability: Challenges, opportunities, and a research agenda. International Journal of Information Management, 53, 102104.
- Patel, D., Kulwant, M., Shirin, S., Kumar, A., Ansari, M. A., & Yadav, A. K. (2022). Artificial Intelligence for Air Quality and Control Systems: Status and Future Trends. Modeling and Simulation of Environmental Systems, 133-152.
- 19. Shafi, U., Mumtaz, R., Anwar, H., Qamar, A. M., & Khurshid, H. (2018, October). Surface water pollution detection using internet of things. In 2018 15th international conference on smart cities: improving quality of life using ICT & IoT (HONET-ICT) (pp. 92-96). IEEE.
- Sun, L., Yan, H., Xin, K., & Tao, T. (2019). Contamination source identification in water distribution networks using convolutional neural network. Environmental Science and Pollution Research, 26(36), 36786-36797.
- 21. Tong, S., & Soskolne, C. L. (2007). Global environmental change and population health: progress and challenges. EcoHealth, 4, 352-362.
- 22. Tunesi, M. M., Soomro, R. A., Han, X., Zhu, Q., Wei, Y., & Xu, B. (2021). Application of MXenes in environmental remediation technologies. Nano Convergence, 8, 1-19.
- 23. van Straalen, N. M. (2002). Assessment of soil contamination-a functional perspective. Biodegradation, 13(1), 41-52.
- 24. Yang, L., Driscol, J., Sarigai, S., Wu, Q., Chen, H., & Lippitt, C. D. (2022). Google Earth Engine and artificial intelligence (AI): a comprehensive review. Remote Sensing, 14(14), 3253.
- 25. Yetilmezsoy, K., Ozkaya, B., & Cakmakci, M. (2011). Artificial intelligence-based prediction models for environmental engineering. Neural Network World, 21(3).